
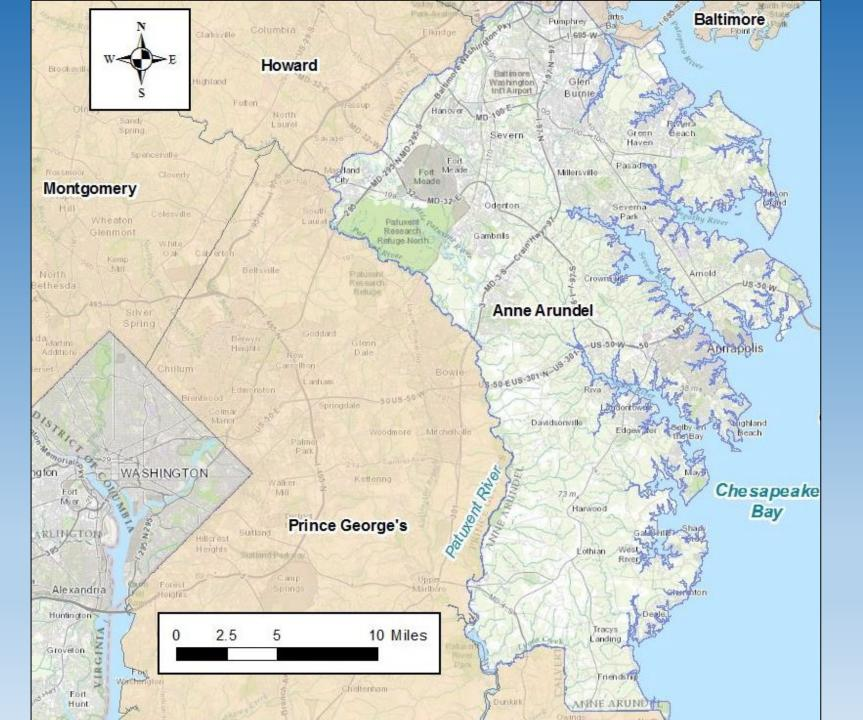


Saving Endangered Cemeteries: Anne Arundel County's Documentation & Public Engagement Efforts



Anastasia Poulos, Archaeological Sites Planner

pzpoul44@aacounty.org, 410-222-7486 Cultural Resources Division, Office of Planning & Zoning, Anne Arundel County Government, MD



Cemetery damaged, families outraged

Cemeteries in Recent
Maryland
Headlines

Developer, neighbors battle over boundaries of old family graveyard

Family seeks restoration of 'lost' cemetery

Plans for subdivision threaten family cemetery

Gone, but not forgotten

Posted: 4:22 PM, Nov 26, 2018 Updated: 11:25 PM, Nov 26, 2018

Displaced graves can't be found at Baltimore cemetery

A Baltimore native began searching for the final resting place of his grandparents two years ago but discovered they were moved and can't be found. Jack Vulgaris, 83, is searching for the graves of his grandparents buried at Trinity Cemetery in east Baltimore years ago.









Updated: 7:32 AM EDT May 10, 2016

Casket, Headstones Drifted From Maryland Cemetery

By Chris Gordon and Andrea Swalec

Published Jun 22, 2015 at 9:42 PM | Updated at 11:58 PM EDT on Jun 22, 2015







Water filling unmarked burial depressions





Vegetation showing the unmarked burials of the enslaved at Whitehall, Annapolis

Cemetery
Preservation
Challenges:
Protection of
Unmarked
Cemeteries







Endangered Cemeteries in Anne Arundel County

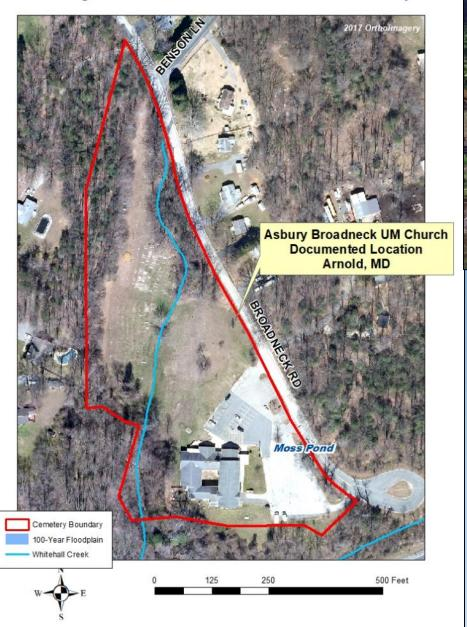




Photo Source: "Historic African-American church secures funding to restore flood damage," by Selene San Felice. *The Capital Gazette*, 10/3/17

Cemeteries impacted by stream erosion and storm flooding:

Asbury Broadneck UM

Church Case Study

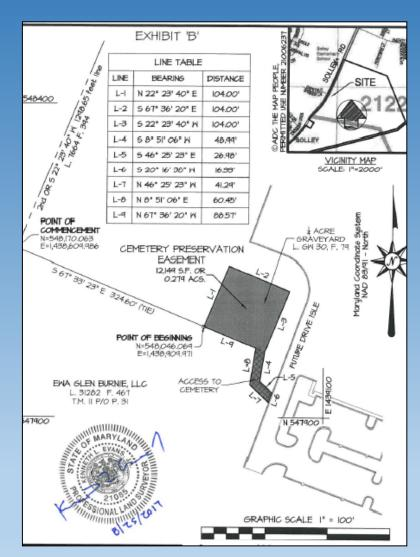
Preservation
Challenges:
Maintenance &
Protection of Historic
Cemeteries







- Maryland State Law includes criminal statutes related to the desecration of cemeteries and laws guiding the management of active cemeteries. Additionally, it provides means of gaining access to cemeteries on private properties, enabling property tax credits, and identifies the Maryland Historical Trust as conservation advisors to historic cemetery owners.
- Anne Arundel County is one of only a handful of local jurisdictions in Maryland that have local ordinances to expressly protect historic cemeteries.
- Regulatory tools for protection (see Anne Arundel County Code, Article 17) include identification during permitting and development.
 - Cemeteries must be avoided/left in place, and are protected in perpetuity through an easement.

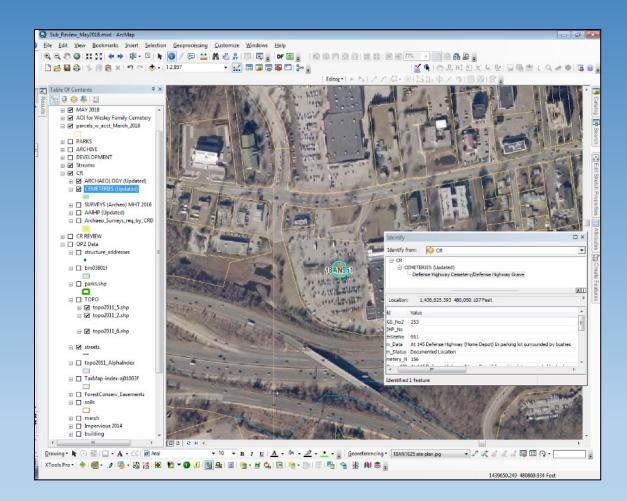


Geographic Information Systems (GIS)

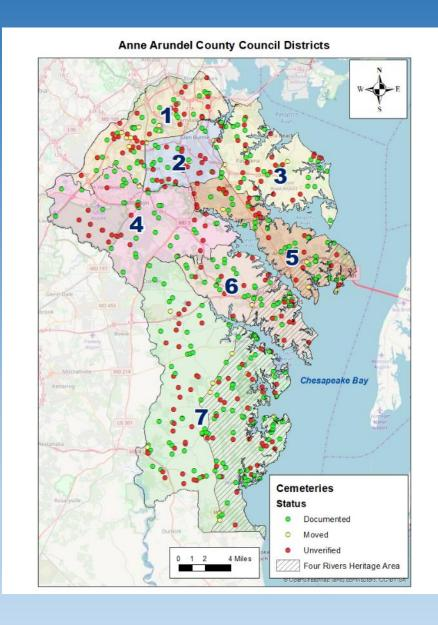
Cemetery Management Tools

GIS Functionality:

- •To ensure the preservation of significant sites and structures
- •To assess potential impacts
- •To use spatial analysis to approach archaeological and historical research questions





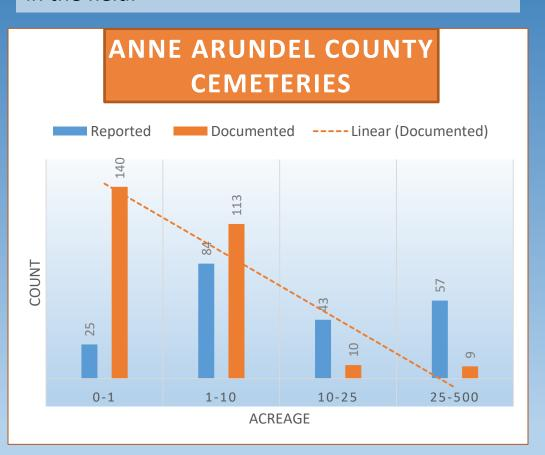


Cemeteries in Anne Arundel County

- ➤ More than 500 Known Cemeteries in the County's Database
- ➤ Almost half (over 200) are unverified

Documented ("It's here")

Its coordinates and features have been recorded in the field.



Reported ("Rumor Has It")

Oral Tradition or Historic Records say the cemetery is in the vicinity, but we have not documented exactly where...

John Macubin Gravesite - Where are you?



Become a member of the Anne Arundel County

Cemetery Preservation Stewardship Program!

Volunteer Documentation Training Workshop

Saturday, October 19, 2019 10:00 am-1:00 pm Harvest Hall at Kinder Farm Park, 1001 Kinder Farm Rd. Millersville, Maryland





Anne Arundel County, Maryland has over 500 known cemeteries. Perhaps you have one on your property or have seen one in your neighborhood. Many of these cemeteries are unrecorded and awaiting rediscovery...

We need your help documenting these important historic places!



Join the County's Cultural Resources Division & the Anne Arundel Genealogical Society at this half-day volunteer training workshop to learn how to document & report cemetery location and conditions. This training will include both a presentation and in-the-field practice. Your help in this effort will enable us to better manage and protect these important historic resources.

FIND OUT MORE HERE:

www.aacounty.org/cemeteries

Citizen Preservation Stewardship Program



Anne Arundel County Cemetery Survey Tool

https://www.aacounty.org/cemeteries

Planning and Zoning

About Us

Vision & Mission

Green Notices

County Code & Bill Updates

Community Revitalization

Cultural Resources

FAQs

About Us

Archaeological Sites

Cemeteries

Current Historic Research

Historic Preservation Tax Credit

Historic Properties Inventory

Scenic and Historic Roads

Volunteer Opportunities & Public Events

Forms C Dublications

Historic Cemeteries

Click here for a guide on the PRESERVATION & PROTECTION of historic cemeteries in Anne Arundel County:

The Resource Guide to Historic Cemeteries of Anne Arundel County

JUST RELEASED, AUGUST 2020

Learn about CEMETERY ICONOGRAPHY in this County by reading the new publication by this County's *Genealogical Society*, supported by the *Cultural Resources Division*, *Arts Council*, & *Trader Foundation*:

Anne Arundel County Cemetery Art.

We need your help in protecting our historic cemeteries!

Click here to learn how to join the <u>Citizen Preservation Stewardship Program</u> for historic cemeteries.

Help is with documenting these important places by using
the <u>digital cemetery documentation APP</u> or

a downloadable documentation FORM.

https://www.aacounty.org/cemeteries

Cemetery Survey & Documentation

The 1st step in developing a Cemetery Preservation Plan:

- General Cemetery
 Survey (Reconnaissance Level)
- 2. Individual Marker Survey (Intensive Level Survey)
- 3. Historical Research
- 4. Cemetery Map

This
 documentation
 provides a
 permanent
 record of the
 cemetery

SURVEYOR NAME & CONTACT INFORMATION (Phone number, Address & Email):	CEMETERY NAME (if known):
(Phone number, Address & Email):	
	Public Private Ownership Unknow (Please circle one)
	ADDRESS:
LOCAL INFORMANT/ CONTACT INFO:	OWNERS NAME/ CONTACT INFO:
DATE OF SURVEY:	ACCESS GRANTED BY:
Landmarks for location, Tax Parcel number or GPS	(Lat/ Long) Coordinates:
SETTING: Rural Suburban Urban	STATUS: Active Inactive Neglected Cemetery
	nunity Rural Movement Municipal Military
☐ Burial of Enslaved People ☐ Institutional ☐ Me EARLIEST DEATH DATE:	emorial Park Pet Cemetery Other: LATEST DEATH DATE:
NUMBER OF BURIALS: □ Unknown □1 □ 2-9	
# VISIBLE MARKERS: 0 0 1-5 06-10 011-20	□ 21-50 □ 51-100 □ >100 EXACT # (IF AVAILABLE):
APPROXIMATE SIZE: (Acreage or dimensions)	□ Excellent □ Fair □ Poor □ Not Maintained/Neglecte
☐ Looted ☐ Unmarked burials ☐ Debris on su	tones
ARE SUPPLEMENTAL CEMETERY HISTORY RESOURCE persons, events, monuments, local informants or de	CES AVAILABLE? (i.e., land records, deeds, plats, significant secondants.) Please describe:
RECOMMENDATIONS: Cleaning Repair	Emergency Stabilization
□Fencing □ Clearing of overgrowth □ Signage □	
□ Agriculture □ Poor Drainage/Flooding/Standing	nt
	e, notable features, etc.):

"Show me the numbers..."

Maryland Real Property Section 14-21

- (4) "Person in interest" means a person who:
 - (i) Is **related by blood or marriage** to the person interred in a burial site;
 - (ii) Has a cultural affiliation with the person interred in a burial site; or
- (iii) Has an interest in a burial site that the Office of the State's Attorney for the county where the burial site is located recognizes is in the public interest after consultation with a local burial sites advisory board or, if such a board does not exist, the Maryland Historical Trust.
- (b) Any **person in interest may request the owner** of a burial site or of the land encompassing a burial site that has been documented or recognized as a burial site by the public or any person in interest to grant reasonable access to the burial site **for the purpose of restoring, maintaining, or viewing the burial site**.
- (c) (1) A person requesting access to a burial site under subsection (b) or (d) of this section may execute an agreement with the owner of the burial site or of the land encompassing the burial site using a form similar to the form below:

Permission to Enter
I hereby grant the person named below permission to enter my property, subject to the terms of the
agreement, on the following dates:
Signed
(Landowner)
Agreement Agreement
In return for the privilege of entering on the private property for the purpose of restoring, maintaining, or
viewing the burial site or transporting human remains to the burial site, I agree to adhere to every law,
observe every safety precaution and practice, take every precaution against fire, and assume all
responsibility and liability for my person and my property, while on the landowner's property.
Signed
(Visitor)

Cemetery Condition Assessment

Excellent

- All tombstones are upright, excellent visibility
- Maintained and manicured by a groundskeeper
- Secure Boundary Enclosure
- No Debris, No Dumping
- Paths visible and maintained

Good

- Less than 25% of markers are toppled or broken
- Enclosure Well Maintained
- Visibility is good
- No Debris or Dumping visible
- Paths visible and maintained

Fair

- 50-75% of markers are toppled or broken
- Mowed occasionally, no landscaping
- Fence needs minor repair
- Visibility of markers is okay
- Debris obvious but not in main part of cemetery
- Visible Paths

Neglected

- Toppled or broken gravestones dominate
- High Vegetation
- Enclosure needs major repairs
- Poor visibility of markers and paths
- Debris, looting, etc. all visible




Cemetery Types

Family Burying Grounds

- Placed at the edge of a field or at the highest point of the property
- Wooden Markers or simple field stones during early settlement period
- Later into the 18th and 19th centuries, sandstone, marble granite markers

- Shade trees often planted nearby
 - Willows
 - Cedars
 - Oaks
- Typically surrounded by a fence

Cemetery Types



Burials of Enslaved Peoples

A burial places for enslaved individuals prior to the end of the Civil War in 1865

Usually there is no enclosure and it is unmarked, although local fieldstones may be used as markers. On occasion, favored enslaved individuals may have a marker provided by the white slaveholder

- Can be set adjacent to family cemeteries of the white slaveholders or at another spot on the property
- Many of these cemeteries are lost, undocumented, or only known through oral tradition

QUICK FIELD GUIDE TO MONUMENT TYPES DIE ON BASE HEADSTONE DIE IN SOCKET FOOTSTONE LAWN-TYPE PLAQUE MARKER CIVIL WAR TYPE DIE. BASE & CAP BOX TOMB PEDESTAL TOMB © Chicora Foundation 1999

Grave Markers and Burials

Counting what you see and what you don't see...



Water filling unmarked burial depressions



Vegetation revealing unmarked burial depressions

Condition Characteristics



Describe the Cemetery Condition

- Overgrown
- Broken Tombstones
- Graffiti
- Looted
- Unmarked Burials

- Debris on the surface
- SunkenTombstones
- Leaning Tombstones
- Animal Burrows
- Fungus on Inscribed Tombstones
- Other...

- Weathered Stones
- No fencing
- Fenced
- Clean and Well-Kept
- Construction
 Disturbance

Condition Assessments



Describe Any Hazards to the Cemetery

- Abandonment
- Development
- Desecration
- Erosion
- Logging

- Poor Drainage/Flooding/ Standing Water
- Unsafe to Visitors
- Other

Cemetery Management



Recommendations

- Cleaning
- Repair
- Emergency Stabilization
- Urgent Attention Needed
- Fencing

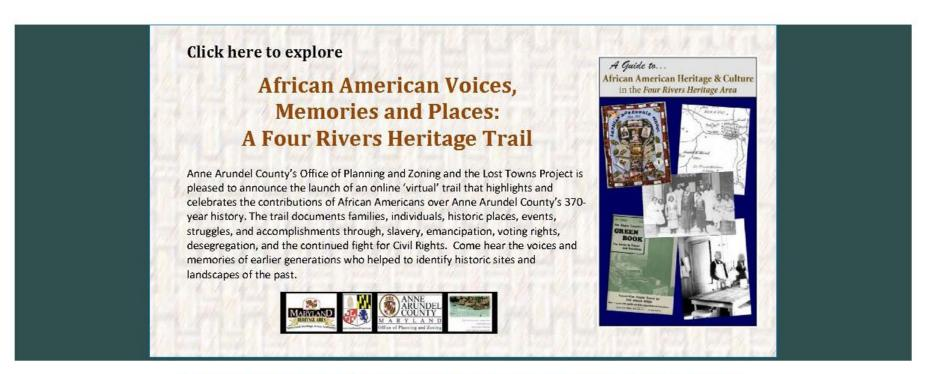
- Clearing of Overgrowth
- Signage
- Historic Designation
- Other

CHALLENGES

- A Lack of Financial Resources
- Digital apps are not as user-friendly for a wider demographic and often can be unreliable in the field
- Digital apps can restrict some user-ability to add information
- Data entry into a useable and standardized system
- Quality Check
- Data-sharing between local and MD State data
- Establishing a mechanism for follow-up/ more intensive survey
- How to publish a cemetery inventory or map that is sensitive to private property owners

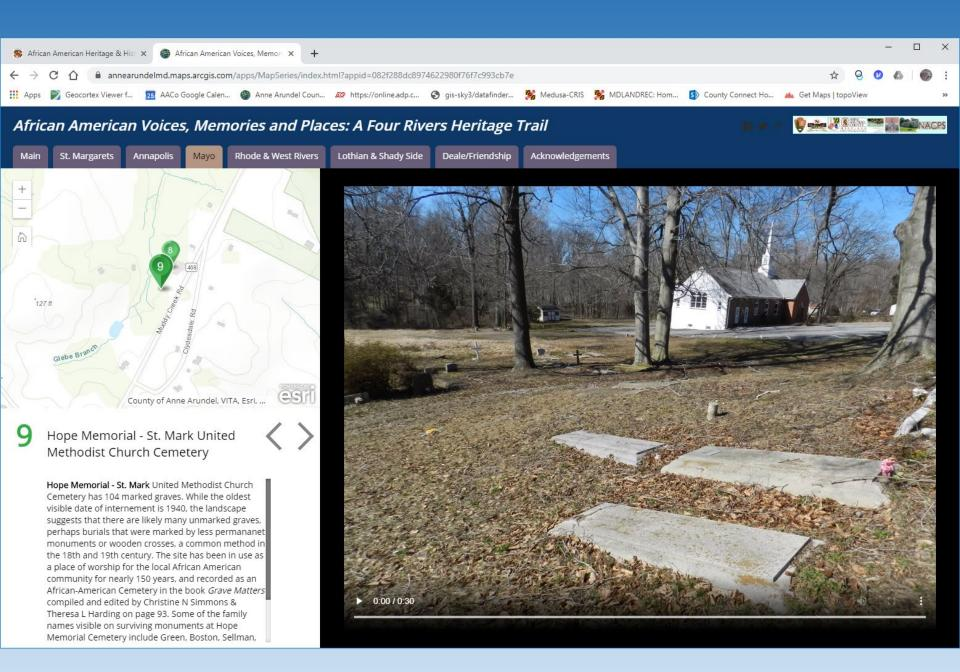
https://www.aacounty.org/AfricanAmericanHeritage

African American Heritage & History

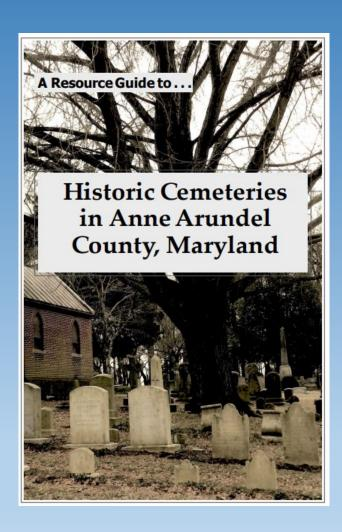


And click here to download and print the companion booklet to the virtual tour,

A Guide to African American Heritage & Culture in the Four Rivers Heritage Area.




https://www.aacounty.org/AfricanAmericanHeritage



Find it here:

https://www.aacounty.org/cemeteries



Find it here:

https://www.aacounty.org/cemeteries

